Altadena Coalition of Neighborhood Associations (ACONA) Let's keep Altadena "The best neighborhood in LA County"! May 28, 2019



Agenda for Tonight's Meeting 7:00 PM – 8:30 PM

- 7:00 PM 7:05 PM Quick introductions and welcome
- 7:05 PM 7:10 PM Extension of Deadline to Register Fences and Hedges

 Ai-Viet Huynh and Alex Garcia, LA County Dept. of Regional Planning
- 7:10 PM 7:30 PM Search & Rescue in Altadena (helicopters, etc)
 Alex Canchola and Dan Paige Altadena Sheriff's Station
- 7:30 PM –7:40 PM Update on Water in Altadena (after the rains)
 - Melvin Matthews, General Manager, Kinneloa Irrigation District
- 7:40 PM 8:00 PM Devil's Gate Reservoir Restoration Project Update


 Brittany Barker & Steve Burger LA County Public Works
- 7:36 PM 8:30 PM Open discussion Q&A
- 8:30 PM Meeting end

Your ACONA Team

- Elliot Gold
- Nina Ehlig
- Melody Comfort Sussy Nemer
- Ellen Walton

- Holly Rundberg
- Carlotta Martin

- 7:05 PM 7:10 PM Extension of Deadline to Register Fences and Hedges
 - Ai-Viet Huynh LA County Dept. of Regional Planning
 - Alex Garcia LA County Dept. of Regional Planning



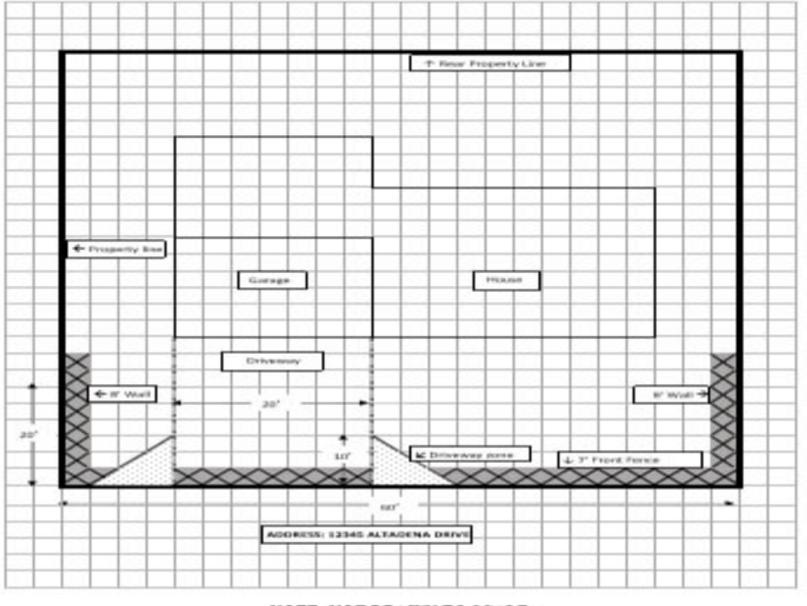
Altadena Residents,

Have you registered your front yard fence, wall, or hedge? The registration deadline has been extended to July 1, 2019!

Applications may be submitted online or in person at any Department of Regional Planning Office and can be found online at planning.lacounty.gov/altadena.

Downtown Los Angeles 320 West Temple St., 13th Floor Los Angeles, CA 90012 **San Gabriel Valley Field Office** 125 South Baldwin Ave Arcadia, CA 91007

For more information, please contact our front counter at (213) 974-6411 or by email at zoningldcc@planning.lacounty.gov



Fence, Wall, and Hedge Compliance Site Plan - SAMPLE

NOTE: NOT DRAWN TO SCALE

Contact us with Questions

- Ai-Viet Huynh
 - AHuynh@planning.lacounty.gov
- Alex Garcia
 - agarcia@planning.lacounty.gov


7:10 PM – 7:30 PM Search & Rescue in Altadena (helicopters, etc)

 Alex Canchola and Dan Paige Altadena Sheriff's Station

Altadena Mountain Rescue Team



Altadena Sheriff's Station





Types of calls for service

- Injured hikers
- Alzheimer's Patients
- Despondent persons
- Missing Children
- Lost Hikers



- Developmentally delayed
- Disaster Related (mud slide / air crashes)
- Response to Criminal-Related Incidents




How persons are located









Hazards

*Fell from ATV




*Rock fell and struck head, shoulder then finger, crushing bone














Frostbite, Rain, Sunburn travel greatly reduced

Coyote Canyon, extremely loose crumbly rock and NO TRAIL



















Other Assignments



Assist in evacuations in mountainous areas and trails







Altadena Mountain Reserve



Searching for dogs who have fallen off trail

2 1/2





We service 18 square miles with approximately 69.9 miles of marked trails of which 37.7 can be driven. Approximately 32.7 miles of marked dirt hiking trails with numerous miles of unmarked trails.

Approximately 964,721 visitors per year:

Eaton Canyon 759,021 persons. (2018 annual attendance, per LA Co. Parks / recreation) Millard Canyon estimated 45,000 persons per year. Arroyo Seco estimated 51,200 persons per year. Las Flores Canyon 109,500

25 member team made up of the following:
12 Reserve Deputies
12 Civilian Volunteers
1 full time Deputy Sheriff

V950

Team on call 24/7

Weekly Operation Leader commitment Search missions:32Rescue missions:58Law Enforcement missions:9Assist other teams / out of county:13

Total missions in **2016**: 112

Eaton Canyon: 7 searches & 30 rescues

<u>137 persons rescued with 3 dogs; 4 mountain bikers</u> <u>death</u> Search missions:25Rescue missions:59Law Enforcement missions:16Assist other teams / out of county:12

Total missions in **2017**: 112

Eaton Canyon: 6 searches & 28 rescues

<u>107 persons rescued with 8 dogs; 4 mountain bikers</u> <u>1 death</u>

Reasons people called: 9 Overdoing it 9 Lost in darkness 17 Off trail 9 Poor trail marking 26 Medical / trip and fall 4 Other

SHERIE

Search missions:18Rescue missions:31Law Enforcement missions:7Assist other teams / out of county:4

Total missions in 2018: 60

Eaton Canyon: 4 searches & 9 rescues

58 persons rescued with 3 dogs 1 human death

Reasons people called: <u>7 Overdoing it</u> <u>4 Lost in darkness</u> <u>8 Off trail</u> <u>4 Poor trail marking</u> <u>15 Medical / trip and fall</u> <u>2 Other</u>

SHERIE

Search missions:6Rescue missions:11Law Enforcement missions:4Assist other teams / out of county:8

Total missions in 2019 (as of 05/03/19): 29

Eaton Canyon: 1 searches & 9 rescues 17 persons rescued with 1 dogs 1 human death

Reasons people called: <u>8 Overdoing it</u> <u>1 Lost in darkness</u> <u>3 Off trail</u> <u>1 Poor trail marking</u> <u>2 Medical</u> <u>8 Trip and fall</u> <u>3 Other</u>

SHERIE



7:30 PM –7:40 PM Update on Water in Altadena (after the rains)

Melvin Matthews, General Manager, Kinneloa Irrigation District



7:40 PM – 8:00 PM Devil's Gate Reservoir Restoration Project Update

Brittany Barker & Steve Burger LA County Public Works

•QUESTIONS?

Please be sure you signed in

(if we already have your email address, we just need your name)

Schedule for remaining ACONA Meetings 2019

- September 24th
- November 26th

Thank you! Questions?