Altadena Coalition of Neighborhood Associations (ACONA)

Let's keep Altadena
"The best neighborhood in LA
County"!

January 23, 2018

Agenda for Tonight's Meeting 7:00 PM – 8:30 PM

- 7:00 PM 7:05 PM Quick introductions and welcome
- 7:05 PM 7:30 PM L A County Department of Public Works Who to Call?
 - James Yang P.E., Department of Public Works, County of Los Angeles
- 7:30 PM –7:50 PM Complete Streets + Altadena
 - Elaine Kunitake, P.E. ,Department of Public Works L A County
- 7:50 PM 7:55 PM Map Your Neighborhood Classes 2018
 - Holly Rundberg, ACONA Co-Founder
- 8:00PM 8:30 PM Open discussion Q&A
- 8:30 PM Meeting end

Your ACONA Team

- Elliot Gold
- Nina Ehlig
- Melody Comfort Dale Comfort
- Sussy Nemer
- Captain Vicki Stuckey
- Sgt. Harvey "Sandy" Crosthwaite

- Holly Rundberg
- Carlotta Martin
- Ellen Walton

7:05 PM – 7:30 PM L A County Department of Public Works - Who to Call?

 James Yang P.E., Department of Public Works, County of Los Angeles

Los Angeles County Department of Public Works

James Yang P.E.
Department of Public Works
County of Los Angeles





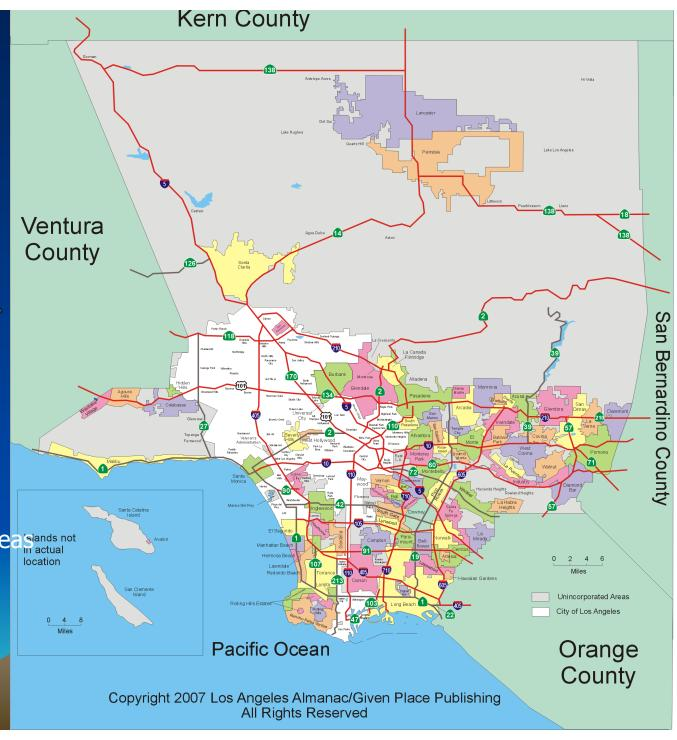




- Headquartered in Alhambra, CA
- 77 Field Offices
- \$2 Billion annual budget
- 4,000 employees



- 4,000 Sq. miles
- 10 Million population
- 88 cities
- 140 unincorporated area slands not actual
- 75 miles of beaches
- 2 islands





Public Works Service Areas

Public Buildings Water Resources

Waste Management

Transportation

Development Services

Emergency Management

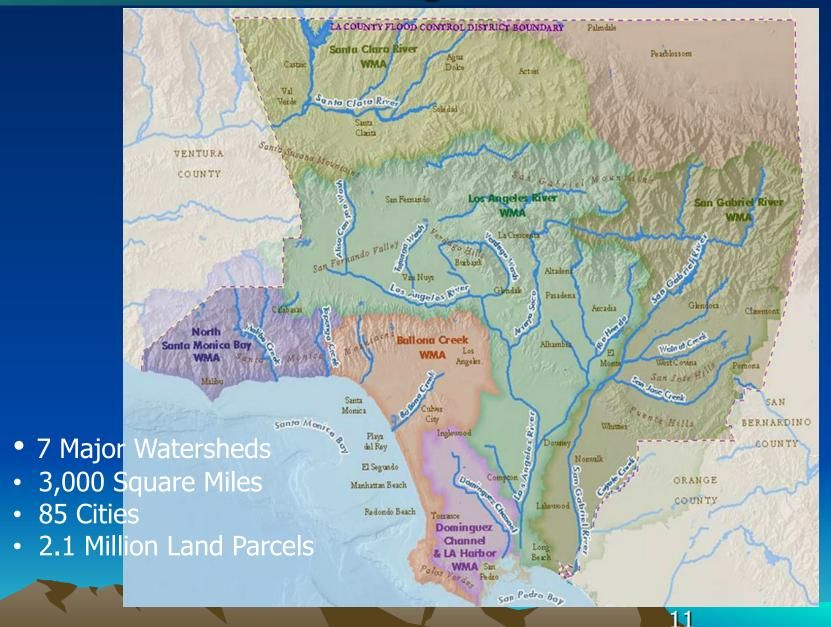




Public Works Service Areas

Public Buildings Water Resources Waste Management Transportation Development Services Emergency Management


Water Resource Management




Water Resources Management


Our mission is to provide sustainable water supplies and healthy watersheds while reducing flood risk for our communities

- Operate and Maintain 14 major dams
- 27 ground water recharge facilities
- 500 miles of open channel
- 2200 miles of underground storm drain
- 80,000 catch basins
- 22 miles Seawater Barrier Facilities





5,250 Miles of Sewers & 155 Pump Stations







Public Works Service Areas

Public Buildings Water Resources Waste Management Transportation Development Services Emergency Management

Waste Management







Waste Reduction and Recycling Programs



Public Works Service Areas

Public Buildings Water Resources Waste Management Transportation Development Services Management



Transportation

Traffic control and/or traffic calming measures

- Stop Signs
- Traffic Signals
- Speed Limit Signs
- Parking Restrictions













Public Works Service Areas

Public Buildings Water Resources Waste Management Transportation Development Services Emergency Management







Public Works Service Areas

Public Buildings Water Resources Waste Management Transportation Development Services Emergency Management

Emergency Response

Building Permits and Code Enforcement

Building Plan Checking/Permits
San Gabriel Valley Office 626-574-0941

Building Rehabilitation and Code Enforcement 626-574-0941

- Overgrown vegetation
- Abandoned vehicles on private property
- · Converted garages
- · Illegal additions and construction

Road Use or Los Angeles County Flood Control District (FCD) Permits

Hollydale Permit Office 562-869-0218 Alhambra Permit Office 626-458-3129

- Encroachment Unit (Alhambra Permit Office)
- o Road closure, banner and pennant and house numbering on curbs
- · Flood Unit, FCD (Alhambra Permit Office)
 - Access to Flood Control District (FCD)
 right of way
- o Encroachment or landscaping within FCD right of way
- Encroachment or landscaping within FCD right of way
- Utility crossing or excavation within FCD right of way
- Connection to, bridge over or overbuilding a FCD facility
- o Catch basin construction or relocation
- o Any modification to an existing FCD facility
- o Construction of new private drain or miscellaneous transfer drain
- · Road Unit
 - o Construction, encroachment and excavation within the road right of way
- Transportation Permits (Alhambra Permit Office)
- o For moving of oversized or overweight loads

Environmental Programs

Trash collection

· Athens Services

888-336-6100

Environmental Information: CleanLA.com, (888) Clean LA, or 888-253-2652

- · Backyard Composting
- · Business Recycling
- · Construction and Demolition Debris Recycling
- Curbside Recycling
- · Electronic Waste
- Home-Generated Sharps Waste
- Household Battery Collection
- Household Hazardous Waste
- Illegal Dumping reporting
- · Recycling and Market Development Zone
- Residential Recycling
- Used Oil Centers
- Waste Tire Recycling

We Want Your Feedback

To report problems, request information, or provide feedback on all County Public Works Services, call 800-966-4379


Countywide Hotline -- 211 for all County Services



County of Los Angeles Department of Public Works

900 SOUTH FREMONT AVENUE ALHAMBRA, CALIFORNIA 91803-1331 Telephone: (626) 458-5100

http://dpw.lacounty.gov





Enriching Lives Through Effective and Caring Service



The Works

A one-stop solution for County residents to report and track services

- REPORT create a new issue
- LOCATE find services in your area
- EVENTS see community events
- STATUS check on an existing issue

Are you tired of seeing vehicles illegally parked on front lawns in your neighborhood? Frustrated by graffiti on public buildings, in local parks and at other landmarks? Don't know which government agency to contact for services, then you need The Works. The Works offers a one-stop solution for County residents to report and track services. If the service is not handled by Los Angeles County, The Works will provide you with the appropriate contact information.

Available for iOS and Android http://dpw.lacounty.gov/theworks







7:30 PM –7:50 PM Complete Streets + Altadena

 Elaine Kunitake, P.E. ,Department of Public Works L A County

Complete Streets + Altadena

Elaine Kunitake, P.E.
Department of Public Works
County of Los Angeles



What is a "Complete Street"?

Streets planned and designed for ALL users

Roadway Users



Motorists (people in vehicles)



Pedestrians (people on foot or in a wheelchair)



Bicyclists (people on bikes)



Transit Riders (people on a bus)

STREETS MOSTLY USED BY CARS



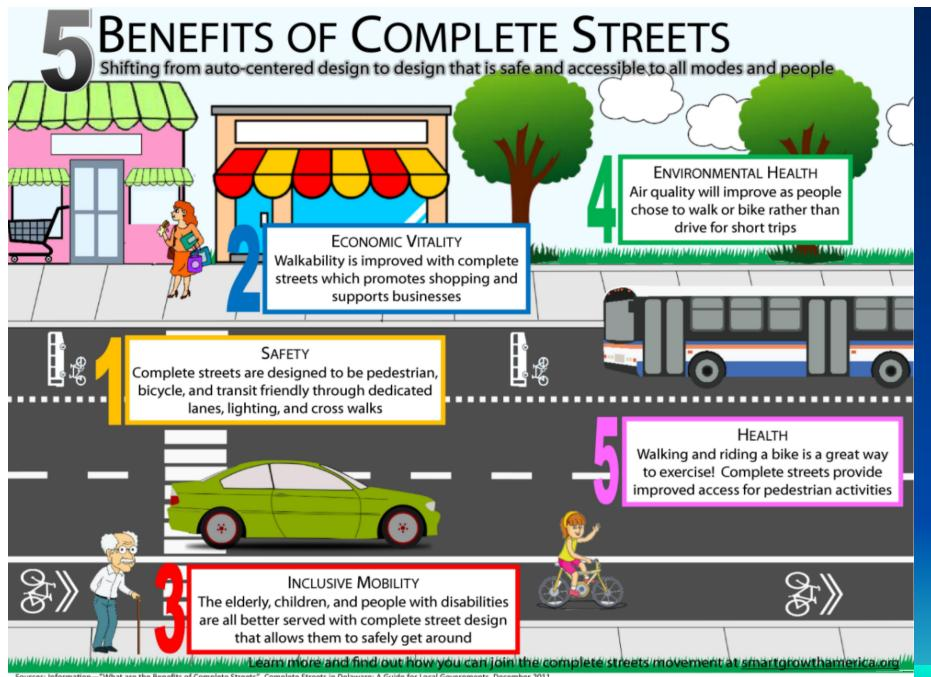


PEDESTRIANS BICYCLES PUBLIC TRANSIT COMMERCIAL

TAXIS

OCCUPANCY VEHICLES

> SINGLE OCCUPANCY VEHICLES



Images—http://images.clipartpanda.com/grass-outline-border-3500154.jpg,http://srcity.org/SiteCollectionImages/SharrowSymbol.jpg,http://www.pageresource.com/clipart/traffic/busses/bus-lane.png,http://cleanclipart.com/tree-clip-art/, http://sweetclipart.com/multisite/sweetclipart/files/bus_public_transit.png,http://www.clipartlord.com/wp-content/uploads/2013/03/car7.png, http://classroomclipart.com/images/gallery/Clipart/Sports/Bicycle_Clipart/TN_girl_on_bicycle.jpg, http://images.clipartpanda.com/shopper-clipart-clip-art-shopping-777654.jpg, https://encrypted-tbn0.gstatic.com/images?q=tbn:ANd9GcRu799GZtqSPcU-qvEDPwx2ujHacGw977bUH8RPqqMa0JQyOAx7, http://apesmart.com/images/APESMART_CLIPART/CLIPART/CLIPART/buildings/bld_clip_g/STORE1.GIF,https://encrypted-tbn1.gstatic.com/images?q=tbn:ANd9GcSSOL5zEyABjRQ5yml5kleJxjQzm7_ibzmH0YQocvVXx7lhJXv

Complete Streets Resources

- Smart Growth America
- National Association of City
 Transportation Officials (NACTO)
- Caltrans Complete Streets Program
- Metro Complete Streets Policy

Implementing "Complete Streets" in Altadena

County Guidelines

- General Plan Mobility Element
 - Bicycle Master Plan
 - Community Pedestrian Plans
- Model Design Manual for Living Streets



What is Vision Zero?

Vision Zero sees traffic deaths and severe injuries as predictable and preventable, and creates goals, measurable objectives, and timelines for eliminating them.



Engineering



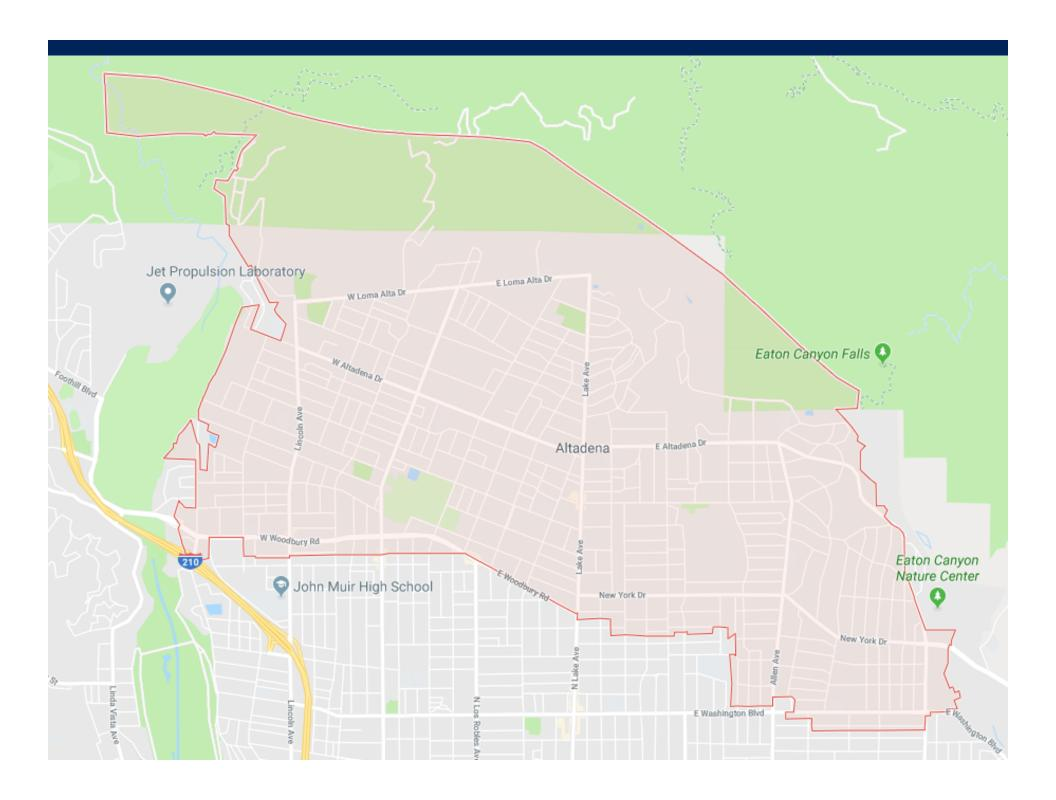
Evaluation



Enforcement



Education




Contact Info

Elaine Kunitake, P.E.
Department of Public Works
County of Los Angeles
ekunitake@dpw.lacounty.gov
626-458-3922



7:50 PM – 7:55 PM Map Your Neighborhood - Classes 2018

- Holly Rundberg, ACONA Co-Founder



ALTADENA

MYN - MAP YOUR NEIGHBORHOOD DISASTER PREPAREDNESS

A DISASTER (opposed to an emergency) is a situation in which 911 is overwhelmed and unable to answer or respond to calls for help. In such a situation, individuals and neighborhoods need to be prepared and able to help themselves and each other medically and mentally for a length of time – possibly two weeks or longer. Do you have enough water, food and medical supplies for your family and pets? Do you know the resources, skills and equipment inventory in your neighborhood?

MYN'S PURPOSE is to educate and empower small groups of neighbors, and prepare them to be self-sufficient. Emergency personnel nationwide are encouraging participation from those who may be willing to host a training in their home or organize hosted group trainings for their immediate neighbors -- 15-30 households -- determined by the reasonable group who can be accessed and attended to within the first crucial hour after a disaster. Learn how to get yourself and your family prepared, and organize a **DISASTER PLAN** for your neighborhood. We – your volunteer Altadena MYN Team -- will provide meeting materials and staff support!

FREE

ALTADENA COMMUNITY PREPAREDNESS

Overview & Training

CHOOSE A SUNDAY
TO GET PREPARED

JANUARY 21
MARCH 18
MAY 20
JULY 15
SEPTEMBER 16
NOVEMBER 4

4:00 p.m. – 6:30 p.m.

Altadena Town & Country Club 2290 Country Club Drive Altadena, CA 91001

RSVP TO 626.798.9919

mynrsvp@gmail.com

Indicate which session you plan to attend - seating is limited! Reservations are a MUST!

•QUESTIONS?

Please be sure you signed in

(if we already have your email address, we just need your name)

Schedule for remaining ACONA Meetings 2018

- March 27th
- May 22nd
- Sept 25th
- Nov 27th

Thank you! Questions?